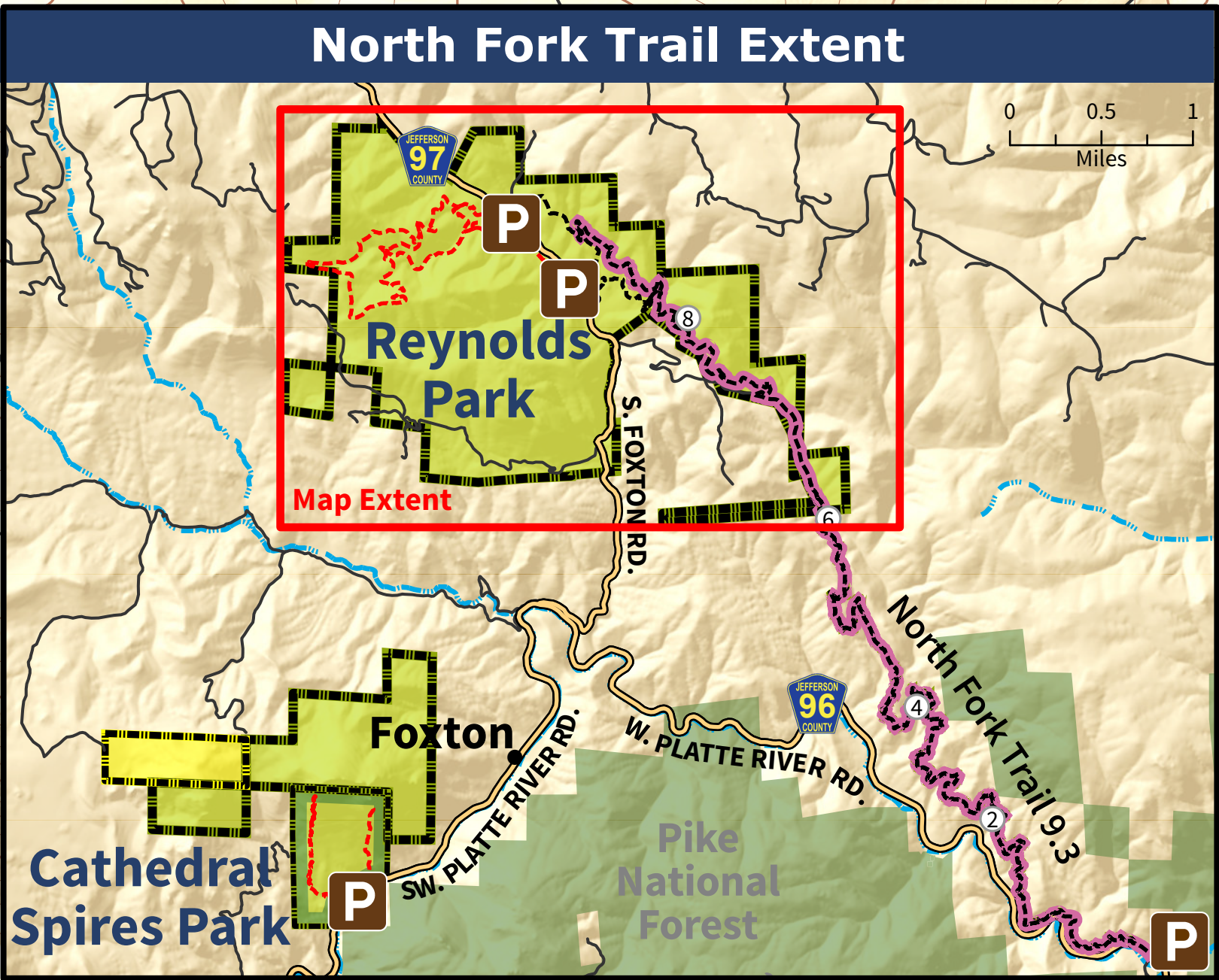
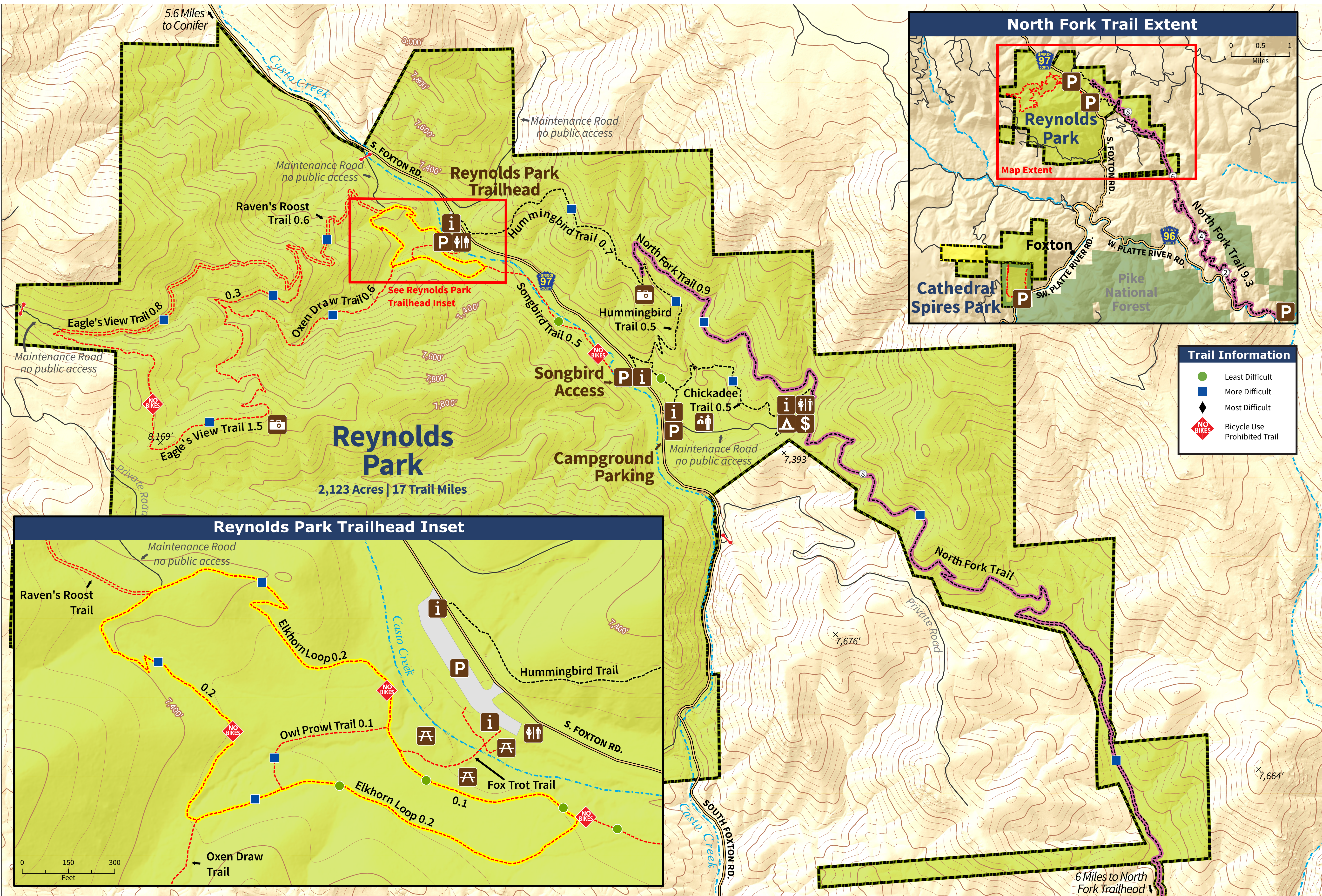



# REYNOLDS PARK



Trail Information

Least Difficult

More Difficult

Most Difficult

Bicycle Use Prohibited Trail

- i

Information
- P

Parking
- ♂ ♀

Restroom
- 📷

Scenic View
- 🏠

Ranger Residence
- 🍷

Picnic Area
- ⛺

Campground\*
- \$

Fee Area\*
- 🔒

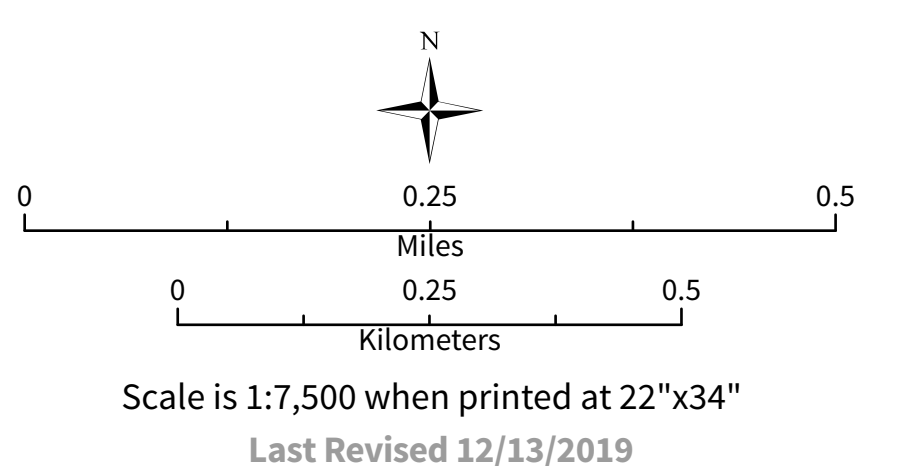
Locked Gate
- 📏

North Fork Trail Mile Marker  
(2 Mile increments; South to North)
- Jeffco Open Space Shared-use Trail\*\*  
(Trail Mileage, Junction to Junction)
- =====

Shared-use Trail and Service Road
- North Fork Trail (9.3 Miles)\*\*\*
- Elkhorn Loop (0.9 Miles)
- Bicycle Use Prohibited Trail
- Bicycle Use Prohibited Trail and Service Road
- =====

Major or Park Access Road
- Local/Service Road
- Contour Line (50' Interval)
- Contour Line (200' Interval)
- ~~~~~

Stream or River
- Jeffco Open Space
- Jeffco Open Space Conservation Easement
- Jeffco Open Space Lease, License, or Easement
- Other Local Park or Open Space
- USDA Forest Service



**In case of an emergency, call 911**  
**Report active violations to Jeffco Dispatch at 303.980.7300**

\* Camping permitted in designated areas only. Campsites require advance online permit and fee. (See campground map for details.)

\*\* Hiker/equestrian trails on west side and shared use trails on east side of South Foxton Road.

\*\*\* Portions of North Fork Trail are through private property. Visitors are required to stay on trails outside of the Reynolds Park boundary.

For more information: [jeffco.us/open-space](http://jeffco.us/open-space)  
303.271.5925

Map Sources: [jeffco.us/open-space/system-map](http://jeffco.us/open-space/system-map)